

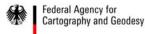


Working Group on Toponymic Data Files and Gazetteers (WG TDFG) of UNGEGN

Meeting in NYC, UNHQ 2 August 2012

Pier-Giorgio Zaccheddu, Convenor

Federal Agency for Cartography and Geodesy



Agenda

Time	TOP#	ТОР	Speaker
09:00 – 09:05	1	Opening	Zaccheddu
09:05 – 09:15	2	Liaison with international standardization bodies (ISO, OGC, Unicode) Comments on the OGC Best Practices Document: Gazetteer Service - Application Profile of the Web Feature Service Candidate Implementation Standard (OGC 11 122r1)? Comments on the European core location vocabulary (ISA programme)?	Zaccheddu
09:15 – 09:25	3	Liaison with the UN Geographic Information Working Group (UNGIWG) / CoE4UNSDI initiative UNSDI Gazetteer Framework project Involve the WG with reviews on scientific outputs - provision of consultancy	Konstanski, Zaccheddu
09:25 – 09:35	4	WG business according to the 10 th UNCSGN Potentially use the WG TDFG to promote GeoNyms - UN Economic Commission for Africa (UNECA)? to contribute to UNGEGN database? to GGIM?	Ezigbalike, Mekasha N.N. All
09:35 - 09:40	5	Next meeting of WG TDFG	All
09:40 – 09:45	6	AOB & Closing WG website hosted by BKG	All



TOP 2: WG business according to liaison activities




- (1) ISO TC 211
- (2) OGC WG on Gazetteers
- (3) Unicode (by Caroline Burgess)

02/08/2012

Meeting of the UNGEGN WG TDFG, NYC, UNHQ

3



(1) ISO TC 211

- In March 2012 the Working Group provided comments on the European core location vocabulary (ISA programme) through the Project Team (PT) 19160 of the International Organization for Standardization's Technical Committee 211 Geographic information/Geomatics (ISO/TC 211).
- The broadest European vocabulary is that for location which covers places, addresses, and geographical geometries.
- The Working Group mainly requested compliance with definitions for geographic names considered in the COMMISSION REGULATION (EU) No 1089/2010 of 23 November 2010 - implementing Directive 2007/2/EC of the European Parliament and of the Council as regards interoperability of spatial data sets and services.
- These definitions are compliant with those published by UNGEGN.




(2) OGC Standards Working Group

- In January 2012 the Working Group contributed to the comments on the Open Geospatial Consortium (OGC) Best Practices **Document: Gazetteer Service - Application Profile of the Web** Feature Service Candidate Implementation Standard (OGC 11 122r1).
- Generally, concerns about keeping ISO 19112 in this updated WFS-G (Best Practice) document, and by extension keeping terms like 'LocationInstances', 'geographicIdentifiers' etc, were expressed.
- Improvements in this OGC approach could be identified too, some of them towards a more feature oriented and understandable concept of modeling places with names as attributes to features in accordance with the European INSPIRE outcome.
- The OGC Gazetteer Best Practice is available at: http://www.opengeospatial.org/standards/requests/83

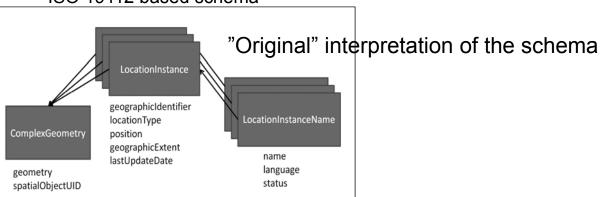
02/08/2012

Meeting of the UNGEGN WG TDFG, NYC, UNHQ

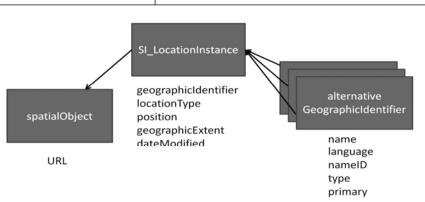


(2) OGC Standards Working Group


ISO 19112 based schema



New interpretaion of the schema



02/08/2012





Status quo for the Unicode Consortium (by Caroline Burgess)

02/08/2012

Meeting of the UNGEGN WG TDFG, NYC, UNHQ

-



TOP 3: Liaison with the UN Geographic Information Working Group (UNGIWG) / CoE4UNSDI initiative



UNSDI Gazetteer Framework project – as part of the CoE4UNSDI

With the support of UNGEGN, the convenor of the Working Group accepted an invitation to join the Science and Technical Advisory Group (STAG) of the UNSDI Gazetteer Framework Project.

The purpose of the STAG is to review the scientific and technical directions taken by the Project Leader and to ensure that technical decisions are compatible with the environments into which they may eventually be delivered.

The convenor foresees **involving the Working Group** with reviews on scientific outputs.

How can the WG TDFG further contribute to the scientific outputs - provision of consultancy?



TOP 4: WG business according to the 10th UNCSGN



Potentially use the WG TDFG for

- (1) to promote **GeoNyms** UN Economic Commission for Africa (UNECA)?
- (2) to contribute to **UNGEGN database**?
- (3) to **GGIM**?

02/08/2012

Meeting of the UNGEGN WG TDFG, NYC, UNHQ

a



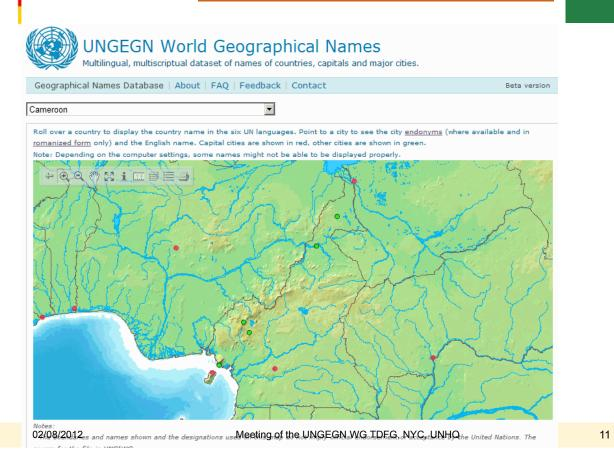
(1) GeoNyms - UNECA initiative






(2) UNGEGN database

http://unstats.un.org/unsd/geoinfo/geonames/Default.aspx






(3) **GGIM**



- In a broader UN context the Working Group recognized the importance of co-operating with GGIM being promoted by the UN Statistics Division and Cartography Section.
- It has been agreed that UNGEGN has different responsibilities and its own mandate must be preserved.
- How can UNGEGN and WG TDFG members to contribute further to GGIM?



TOP 5: Next meeting of WG TDFG




- ICC 2013 in Dresden, Germany?
- Another meeting before the next UNGEGN session, 2014? (by All)

02/08/2012

Meeting of the UNGEGN WG TDFG, NYC, UNHQ

13



TOP 6: AOB & Closing

Any Other Business:

- WG TDFG website: content to be updated with more information about national and regional projects, papers/presentations at international meetings, technical workshops, etc.
- https://network.gdide.org/display/wgtdfg/Working+Group+on+Toponymic+D ata+Files+and+Gazetteers+of+UNGEGN







... Thank you!

See you somewhere in 2012, 2013 ...!

02/08/2012

Meeting of the UNGEGN WG TDFG, NYC, UNHQ

15